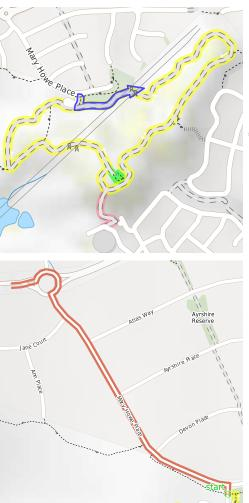


Loop trail is a dog-friendly circuit walk in William Howe Regional Park, with several access points. You'll have great views on the way, especially from the Turkeys Nest lookout and picnic area where you can take a break and have a picnic. Let us begin by acknowledging the Dharawal people, Traditional Custodians of the land on which we travel today, and pay our respects to their Elders past and present.





Rough track, where fallen trees and other obstacles are likely

Quality of track	Clear and well formed track or trail (2/6)
Gradient	Short steep hills (3/6)
Signage	Minimal directional signs (4/6)
Infrastructure	Limited facilities (such as cliffs not fenced, significant creeks not bridged) (4/6)
Experience Required	No experience required (2/6)
Weather	Foretasted & unexpected storms and severe weather may impact on navigation and safety $(4/6)$

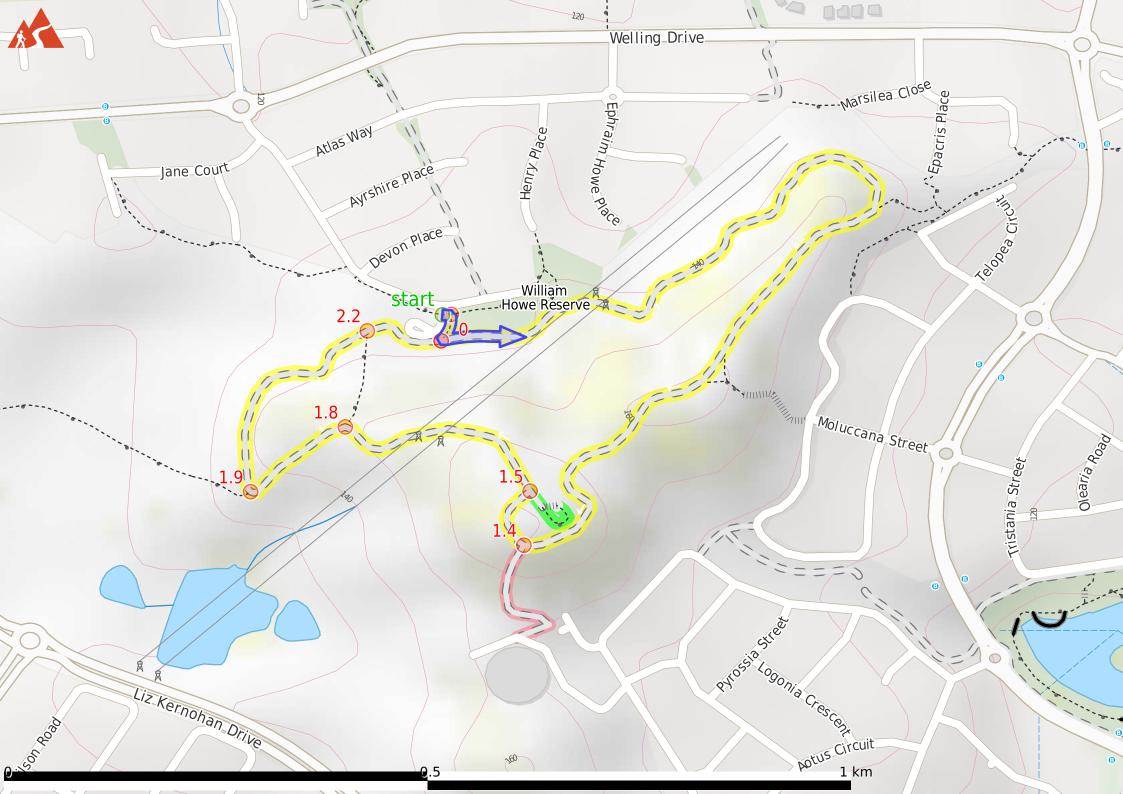
Getting to the start: From Welling Drive, Narellan Vale.

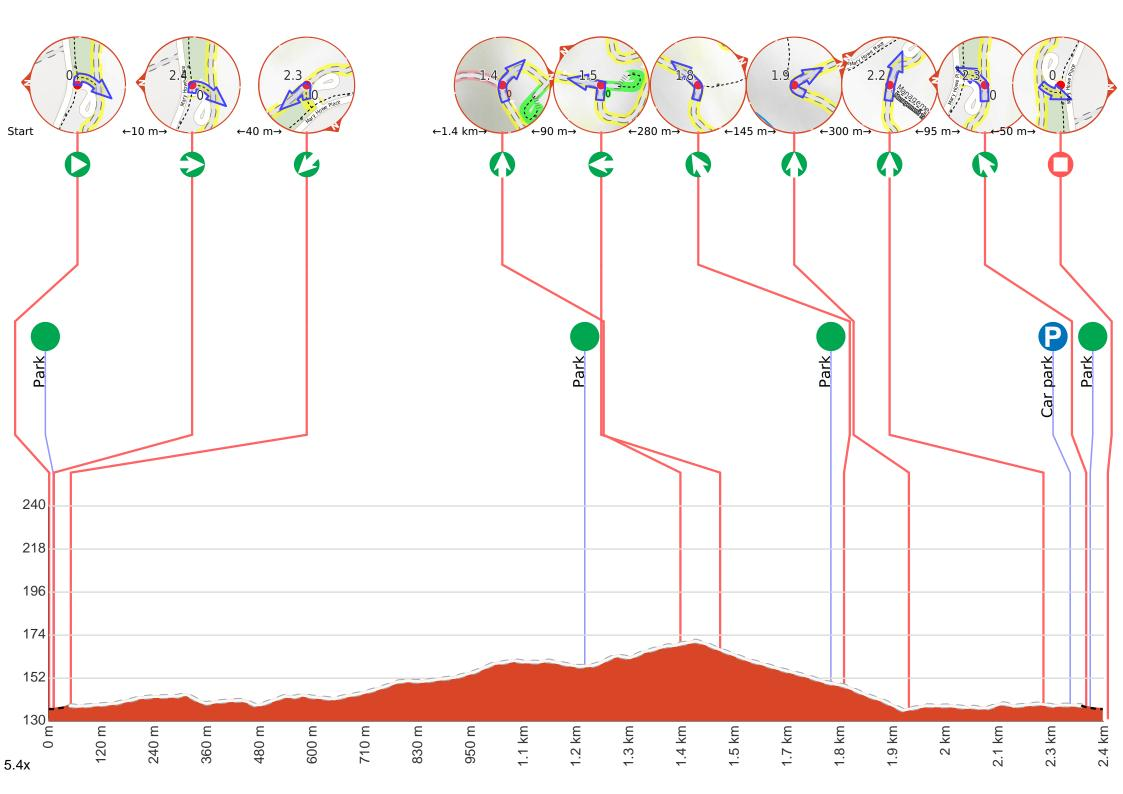
- Turn on to Mary Howe Place then drive for 420 m
- Turn right and drive for another 15 m

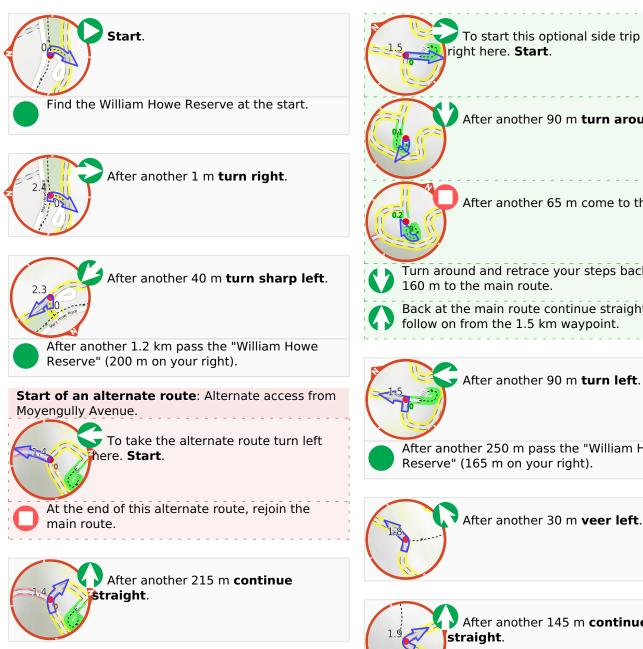
## Before you start any journey ensure you;

- Tell someone you trust where you are going and what to do if you are late returning
- · Have adequate equipment, supplies, skills & knowledge to undertake this journey safely
- Consider weather forecasts, park/track closures & fire dangers
- Can respond to emergencies & call for help at any point
- · Are healthy and fit enough for this journey
- If not, change plans and stay safe. It is okay to delay and ask people for help.









Start of an optional side trip: Sidetrip to Turkeys Nest lookout and picnic area.




After another 65 m come to the end.

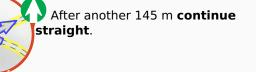
Turn around and retrace your steps back the

Back at the main route continue straight and follow on from the 1.5 km waypoint.

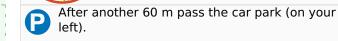
After another 90 m turn left.

After another 250 m pass the "William Howe Reserve" (165 m on your right).





After another 300 m continue straight.



left).



After another 35 m veer left.

After another 9 m head into the "William Howe Reserve".

After another 30 m turn left.



After another 10 m come to the end.