

Weir View Walking Track (Gundungurra Country)

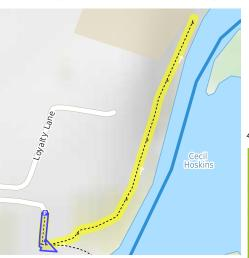








Starting from Cecil Hoskins picnic area at the end of Cecil Hoskins Access Road this short return walk leads along Moss Vale with scenic views over the area. Let us begin by acknowledging the Gundungurra people, Traditional Custodians of the land on which we travel today, and pay our respects to their Elders past and present.





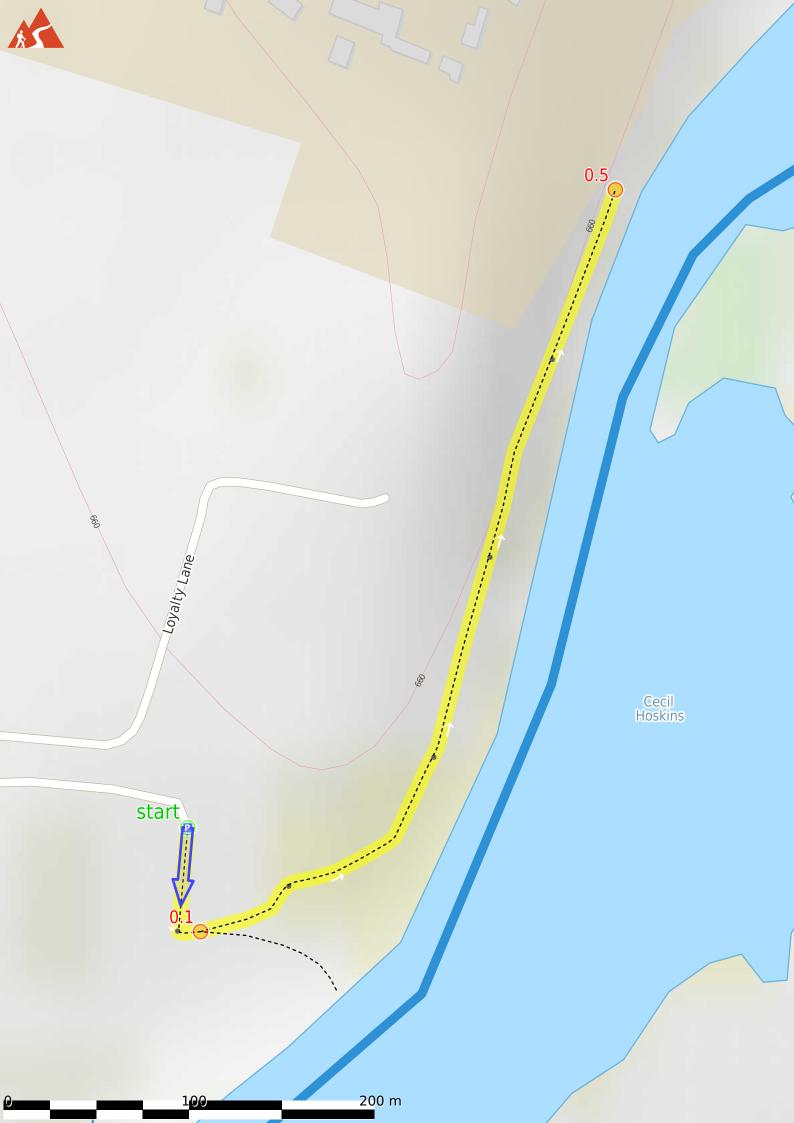
Class 2 of 6 Clear and well formed track or trail	
Quality of track	Clear and well formed track or trail (2/6)
Gradient	Flat, no steps (1/6)
Signage	Clearly signposted (2/6)
Infrastructure	Generally useful facilities (such as fenced cliffs and seats) (2/6)
Experience Required	No experience required (2/6)
Weather	Weather generally has little impact on safety (2/6)

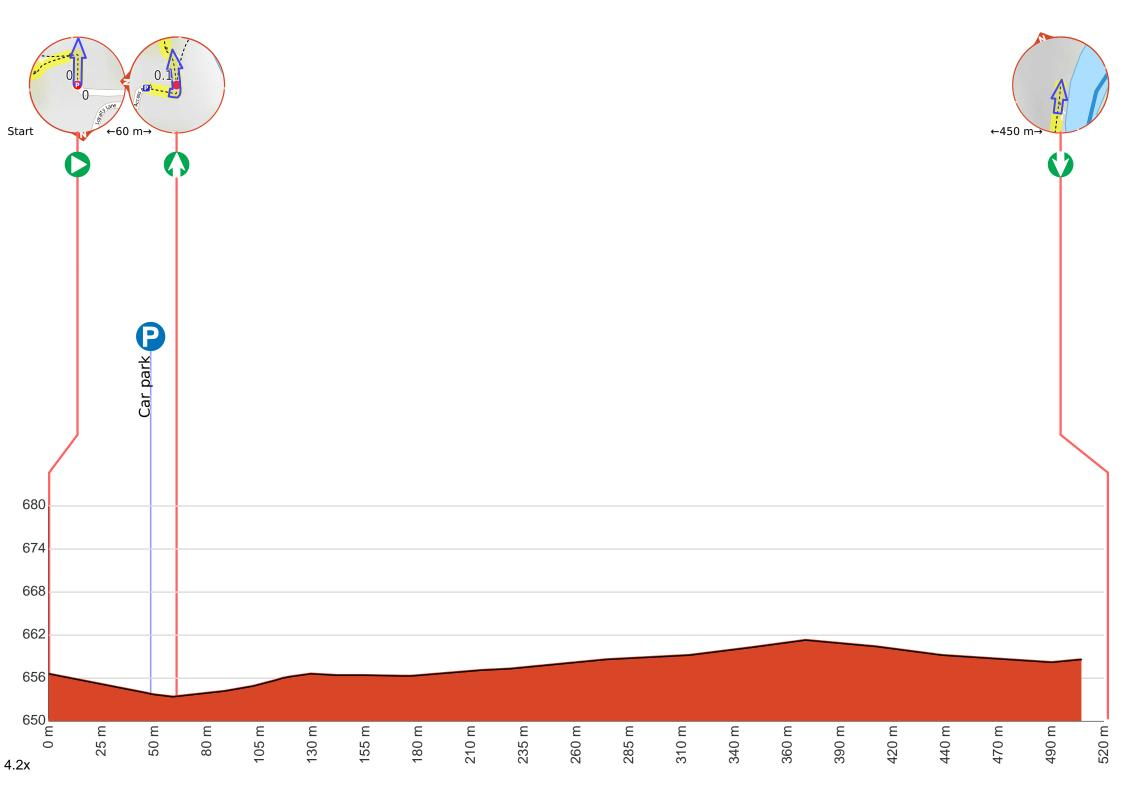
Before you start any journey ensure you;

- Tell someone you trust where you are going and what to do if you are late returning
- Have adequate equipment, supplies, skills & knowledge to undertake this journey safely
- Consider weather forecasts, park/track closures & fire dangers
- Can respond to emergencies & call for help at any point
- · Are healthy and fit enough for this journey

If not, change plans and stay safe. It is okay to delay and ask people for help.









After 50 m to find the "Cecil Hoskins".



Continue another 450 m to find the end. Then turn around here and retrace the main route for 510 m to get back to the start.