

RSL Walk

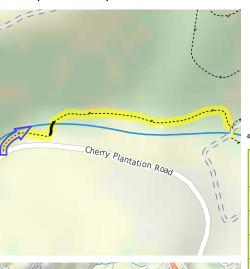
15 min to 20 min 10 min to 30 min





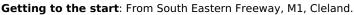


Starting from the car park on Cherry Plantation Road, Belair National Park, this walk takes you past two war memorial groves via the RSL Walk. This short walk links two war memorial groves on the banks of Minno Creek, passing through native bushland inhabited by birds, koalas, kangaroos and bandicoots. The RSL (Returned & Services League) Walk begins at the remnants of a historic grove of Japanese cherry trees, planted in 1922 in memory of fallen WWI soldiers. Following the creek, the trail meanders through Sparkes Gully to an avenue of tall sequoias, planted in 1962 to commemorate the Australians and Americans who served in WWII and Korea. This easy, well-shaded and partially boardwalked trail is suitable for prams and all fitness levels. There are some gentle slopes and sections that can get muddy after rainfall, so wheelchair users may need assistance. Dogs are allowed, but must be kept on a leash. Let us begin by acknowledging the Traditional Custodians of the land on which we travel today, and pay our respects to their Elders past and present.





Class 1 of 6 Smooth and hardened path	
Quality of track	Smooth and hardened path (1/6)
Gradient	Flat, no steps (1/6)
Signage	Clearly signposted (1/6)
Infrastructure	Generally useful facilities (such as fenced cliffs and seats) (1/6)
Experience Required	No experience required (1/6)
Weather	Weather generally has little impact on safety (1/6)



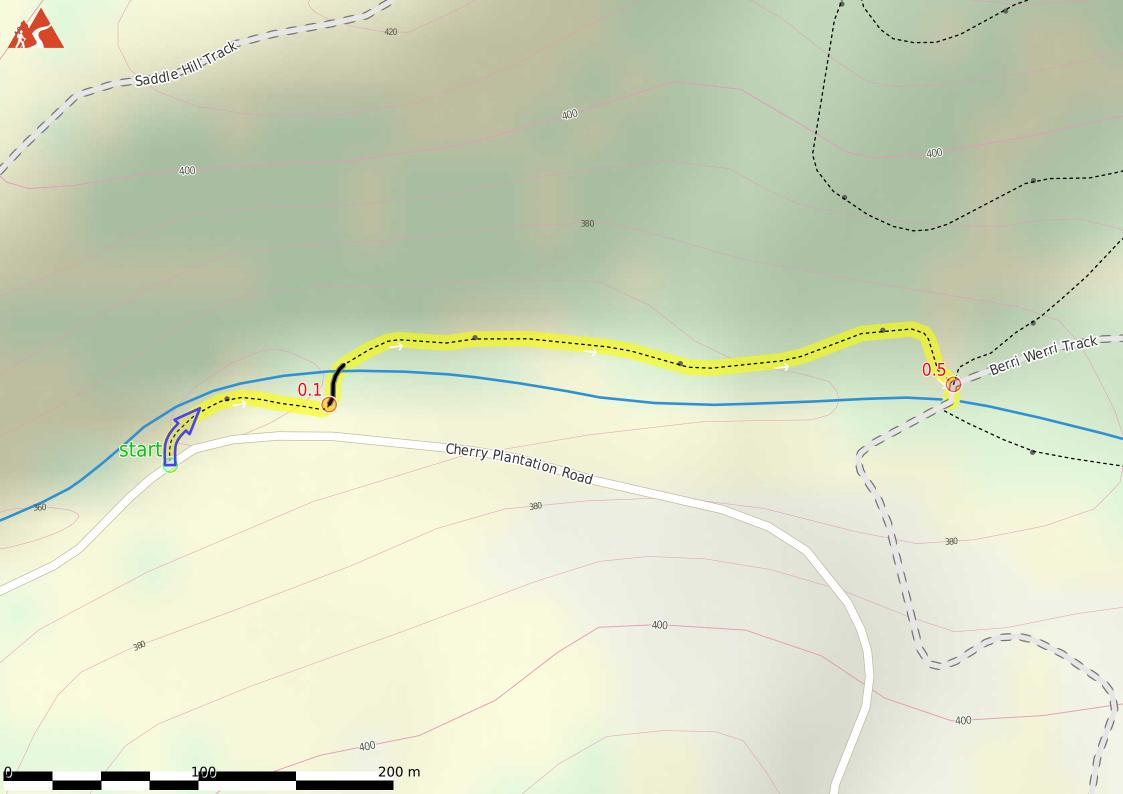
- Turn on to Crafers Interchange Offramp, M1 then drive for 510 m
- At roundabout, take exit 3 onto Waverley Ridge Road, B28 and drive for another 230 m
- At roundabout, take exit 1 onto Waverley Ridge Road, B28 and drive for another 4.5 km
- Turn sharp right onto Melville House Track and drive for another 380 m
- Keep right onto Melville House Track and drive for another 400 m
- Turn left onto Melville Hill Track and drive for another 80 m
- Turn left onto Cherry Plantation Road and drive for another 630 m

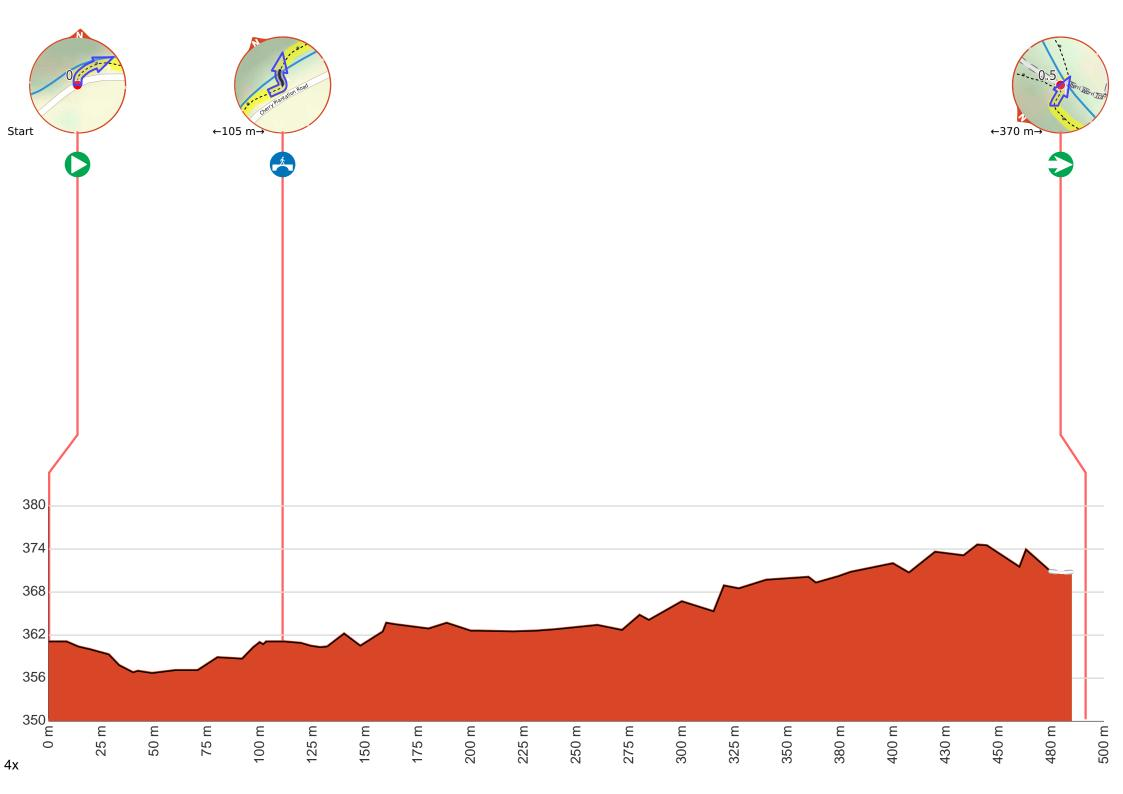
Before you start any journey ensure you;

- Tell someone you trust where you are going and what to do if you are late returning
- Have adequate equipment, supplies, skills & knowledge to undertake this journey safely
- Consider weather forecasts, park/track closures & fire dangers
- Can respond to emergencies & call for help at any point
- · Are healthy and fit enough for this journey

If not, change plans and stay safe. It is okay to delay and ask people for help.

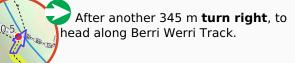






Getting started: From the car park on Cherry Plantation Road, Belair National Park, head past the gate along the gravel trail, passing an informative sign (to your right). After about 50 metres, you'll reach the trailhead of the RSL Walk, marked with an informative sign about the Cherry Tree Memorial. Head along the trail, following the 'RSL Walk' trail markers, and continue the RSL Walk.







Continue another 10 m to find the end. Then turn around here and retrace the main route for 480 m to get back to the start.