

Gerliwany-gerring Banan Track (Miriuwung Country)

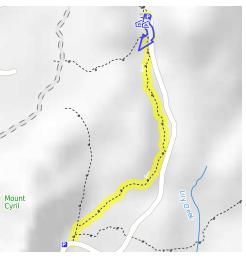








Starting from the car park at the end of Hidden Valley Road, Kununurra, this return walk takes you on a stroll through a savanna woodland in Mirima National Park. This colourful walk is completed with beautiful displays of rock formations and colours scattered throughout the woodland. The area also hosts a number of wild animals such as rock wallabies and wallaroos. Interpretive signs along the way inform visitors about the Aboriginal History of Miriuwung People and the park. Additionally, the journey can be completed as a one-way walk. Let us begin by acknowledging the Miriuwung people, Traditional Custodians of the land on which we travel today, and pay our respects to their Elders past and present.





Class 3 of 6 Formed track, with some branches and other obstacles	
Quality of track	Formed track, with some branches and other obstacles (3/6)
Gradient	Gentle hills with occasional steps (2/6)
Signage	Clearly signposted (2/6)
Infrastructure	Generally useful facilities (such as fenced cliffs and seats) (2/6)
Experience Required	No experience required (2/6)
Weather	Weather generally has little impact on safety (2/6)



Getting to the start: From Victoria Highway, 1, Kununurra.

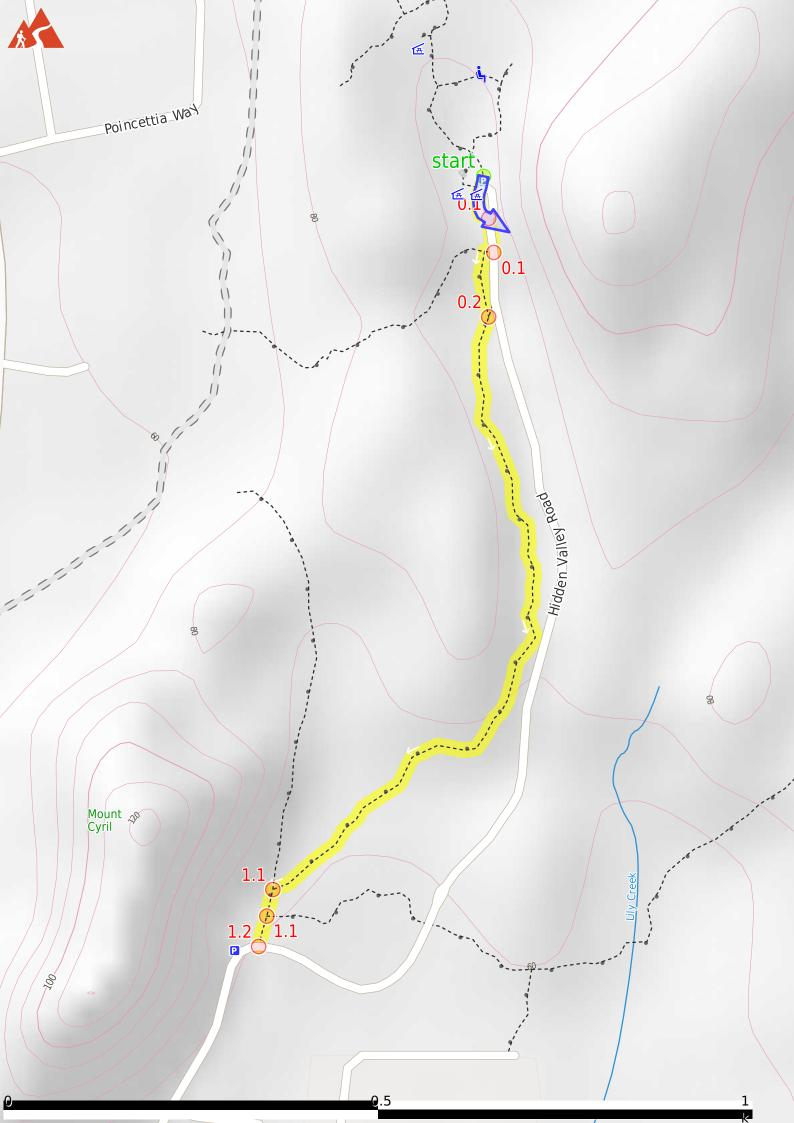
- Turn on to Weaber Plain Road then drive for 440 m
- Turn right onto Barringtonia Avenue and drive for another 275 m
- Turn left onto Hidden Valley Road and drive for another 1.6 km
- Turn left onto Hidden Valley Road and drive for another 45 m

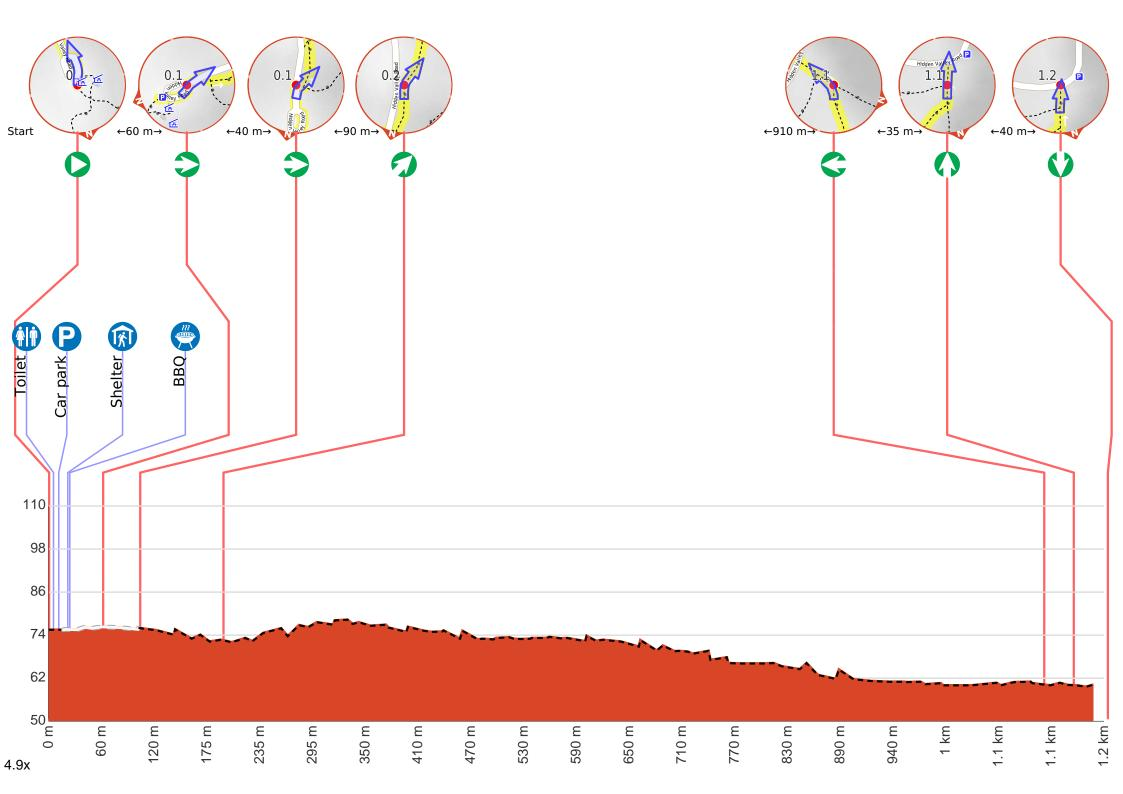
Before you start any journey ensure you;

- Tell someone you trust where you are going and what to do if you are late returning
- · Have adequate equipment, supplies, skills & knowledge to undertake this journey safely
- Consider weather forecasts, park/track closures & fire dangers
- · Can respond to emergencies & call for help at any point
- · Are healthy and fit enough for this journey

If not, change plans and stay safe. It is okay to delay and ask people for help.





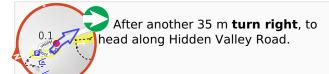


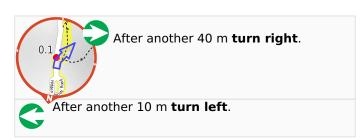
Getting started: From Hidden Valley Road (about 70 metres south of the road's end), pass through the bollard and head towards the slanted "Walking in Mirima" sign along the dirt path as you move perpendicularly away from the road. Before reaching the said sign, turn left and head along the subtly formed dirt track. Follow the said track as you align with the road (to your left) to continue along the Gerliwany-gerring Banan Track.

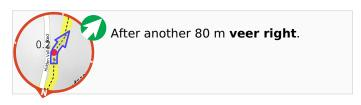


Start.

- Find the toilet at the start.
- Find the car park at the start.
- After another 10 m pass the shelter (6 m on your right).
- Then pass the BBQ (30 m on your right).









After another 910 m turn left.



- After another 40 m come to a cemetery.
- About 30 m past the end is a car park.

