

## Riverside and Golf Course Walk

(Ngarigo Country)

🏃 1 h 15 min to 2 h 30 min









This walk explores the Thredbo River from the village then loops around the golf course before returning along the roads to the Valley Terminal. You will see some snow gum forests and enjoy the Thredbo River from many angles. Allow some extra time to sit on a rock beside the river and enjoy the trout swimming past. Let us begin by acknowledging the Ngarigo people, Traditional Custodians of the land on which we travel today, and pay our respects to their Elders past and present.





Class 3 of 6 Formed track, with some branches and other obstacles	
Quality of track	Formed track, with some branches and other obstacles (3/6)
Gradient	Short steep hills (3/6)
Signage	Directional signs along the way (3/6)
Infrastructure	Generally useful facilities (such as fenced cliffs and seats) (1/6)
Experience Required	No experience required (1/6)
Weather	Storms may impact on navigation and safety (3/6)

Getting to the start: From Barry Way

- Turn on to Kosciuszko Road then drive for 1.8 km
- Keep left onto Alpine Way and drive for another 17.5 km
- Keep left onto Alpine Way and drive for another 13.3 km
- Turn right onto Friday Drive and drive for another 910 m
- At roundabout, take exit 3 onto Friday Drive and drive for another 970 m

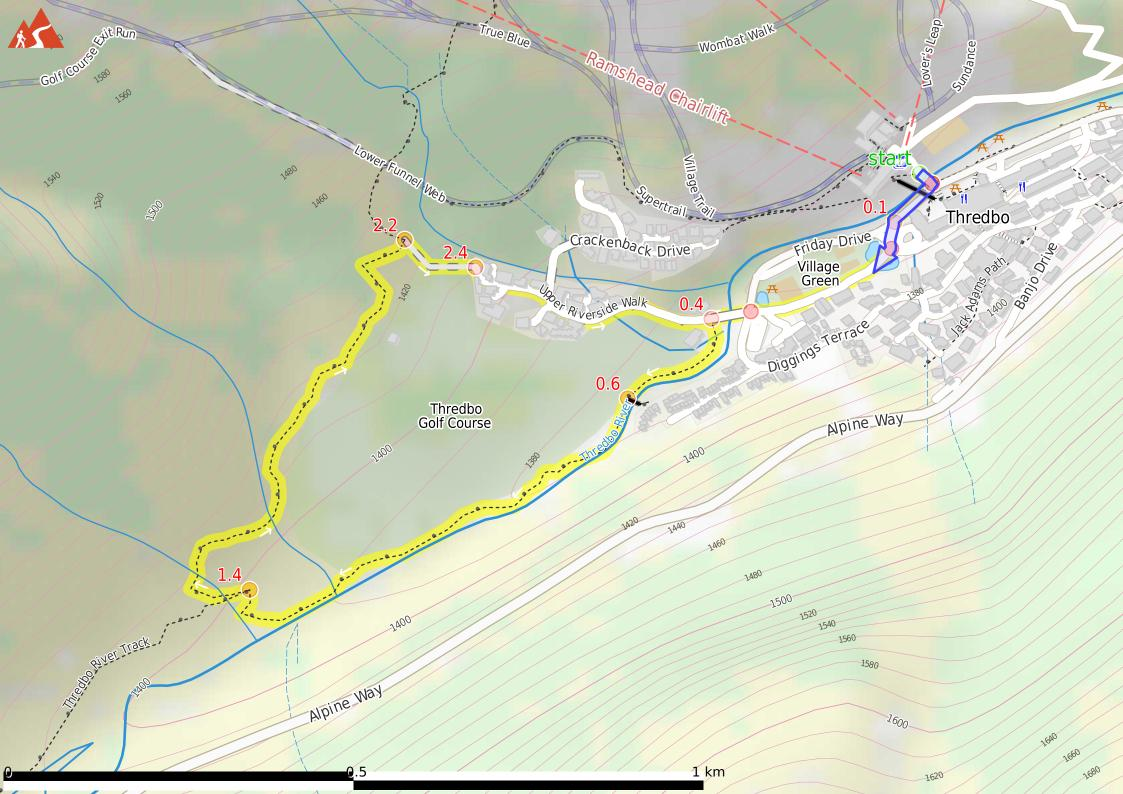


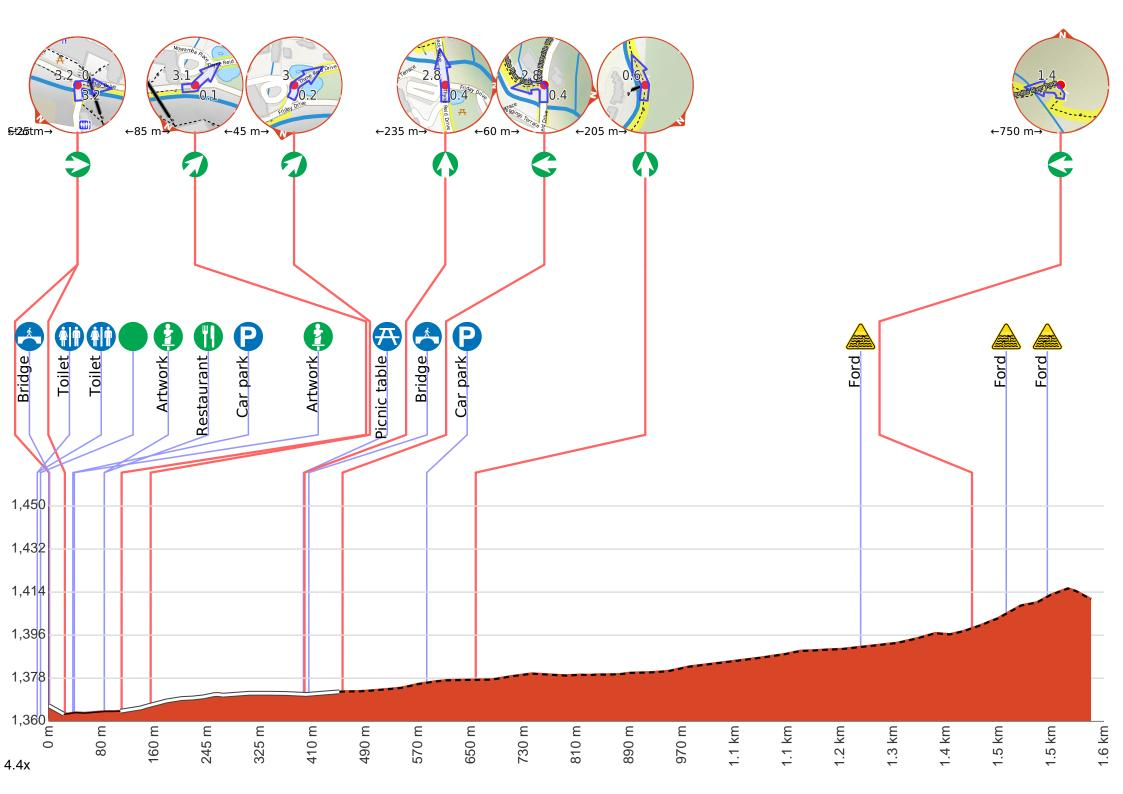
## Before you start any journey ensure you;

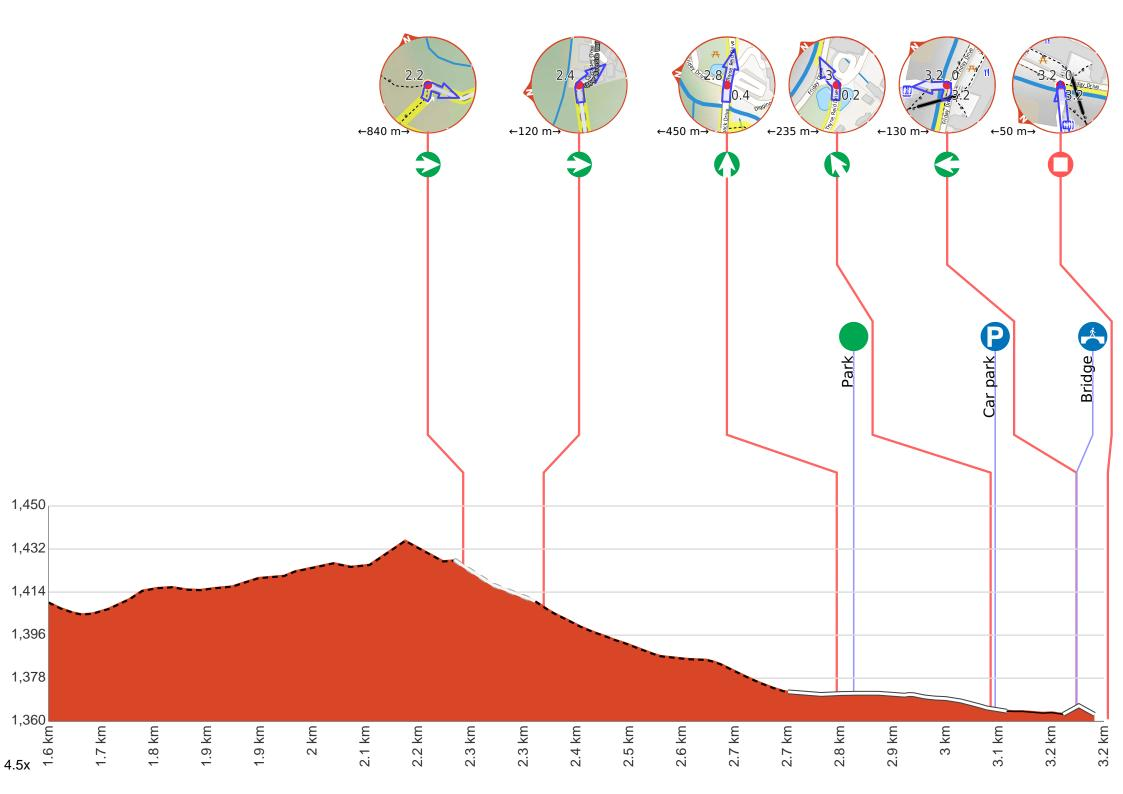
- Tell someone you trust where you are going and what to do if you are late returning
- Have adequate equipment, supplies, skills & knowledge to undertake this journey safely
- Consider weather forecasts, park/track closures & fire dangers
- Can respond to emergencies & call for help at any point
- Are healthy and fit enough for this journey

If not, change plans and stay safe. It is okay to delay and ask people for help.









Getting started: From the big map outside the ticket store at the bottom of the Kosciuszko Express Chairlift, this walk follows the 'Riverside Walk' sign down to cross the bridge over Thredbo River. Here the walk turns right onto Friday drive and follows the footpath under the footbridge heading between the road and the river. The walk follows the road past the children's playground (on your left) and beside the car park, past the pond to come to a four-way intersection with 'Diggings Terrace', just past a small pond. Turn right: From the intersection, this walk follows the 'Crackenback Drive' sign across the bridge, over Thredbo River. The walk

then comes to a signposted intersection in

front of the 'Thredbo Memorial Community



Centre'.

Start.



Then cross the bridge (about 25 m long)



Kosciuszko Express Chairlift (about 35 m back from the start).



This is one of the few lifts operating in the summer months at Thredbo, and is made quite popular by thousands of people walking to the summit of Mt Kosciuszko each year. Lift tickets can be purchased from the store at the bottom of the chairlift. Lift tickets are \$31 return (\$25 one way) per person. This lift is generally closed during November and May for maintenance each year, but the the Snowgum chair can be used at this time instead, this will add extra walking time to you walk.



After 95 m pass the artwork (70 m on your left).



Then pass the "Cascades" (75 m on your left).



Then pass the car park (10 m on your left).



Then pass the artwork (25 m on your left).



Turn right.



There is a toilet (about 40 m back from the start)., male.



There is a toilet (about 40 m back from the start)., female.



After another 70 m (at the intersection of Mowamba Place & Friday Drive) **veer right**, to head along Mowamba Place (a residential road).



After another 30 m **continue straight**, to head along Mowamba Place.



After another 10 m (at the intersection of Thyne Reid Drive & Mowamba Place)

veer right, to head along Thyne Reid
Drive



After another 210 m **continue straight**, to head along Thyne Reid Drive.



After another 20 m pass the picnic table (25 m on your right).



After another 2 m (at the intersection of Friday Drive & Thyne Reid Drive)

continue straight, to head along

Crackenback Drive.



After another 7 m cross the bridge (about 50 m long)



At the intersection of Crackenback Drive & Thredbo River Track **turn left**, to head along Thredbo River Track (a walking track).



After another 130 m pass the car park (5 m on your right).



After another 75 m continue straight, to head along Thredbo River Track.



After another 590 m cross the ford.



After another 170 m (at the intersection of Thredbo River Track & Upper Riverside Walk) **turn left**, to head along Upper Riverside Walk.



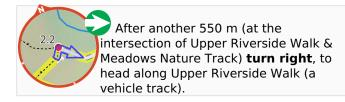
After another 50 m cross the ford.



After another 65 m cross the ford.



After another 170 m cross the ford.



After another 120 m (at the intersection of Cascades Close & Upper Riverside Walk) **turn right**, to head along Upper Riverside Walk (a walking track).

After another 60 m **continue straight**, to head along Upper Riverside Walk.

After another 390 m (at the intersection of Thyne Reid Drive & Diggings Terrace) **continue straight**, to head along Thyne Reid Drive.

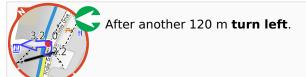
After another 25 m **continue straight**, to head along Thyne Reid Drive.

Then pass the "Village Green" (on your left).

After another 210 m (at the intersection of Mowamba Place & Thyne Reid Drive) **veer left**, to head along Mowamba Place.

After another 7 m pass the car park (7 m on your right).

After another 5 m **continue straight**, to head along Mowamba Place.





Then cross the bridge



After another 50 m come to the end.