

Kanangra Waterfall Walk



30 min to 45 min

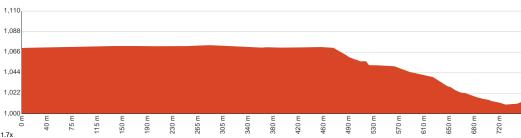




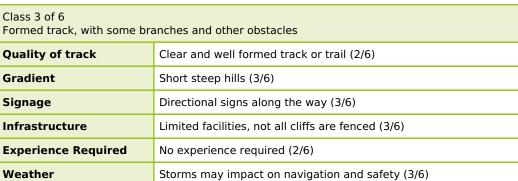


Starting from Kanangra Walls car park this return walk in Kanangra-Boyd National Park takes you to Kanangra and Kalang Falls with views over the cascades. Let us begin by acknowledging the Traditional Custodians of the land on which we travel today, and pay our respects to their Elders past and present.









Getting to the start: From Edith Road, 1

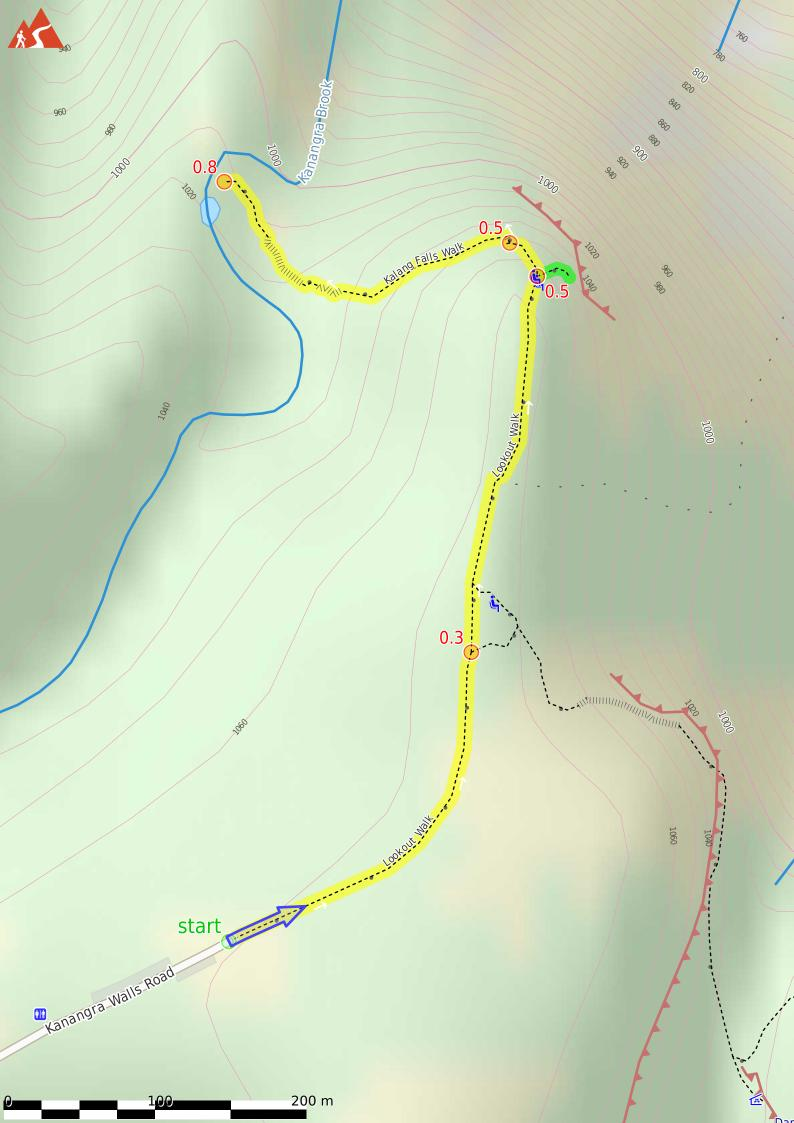
• Turn on to Kanangra Walls Road then drive for 27.4 km

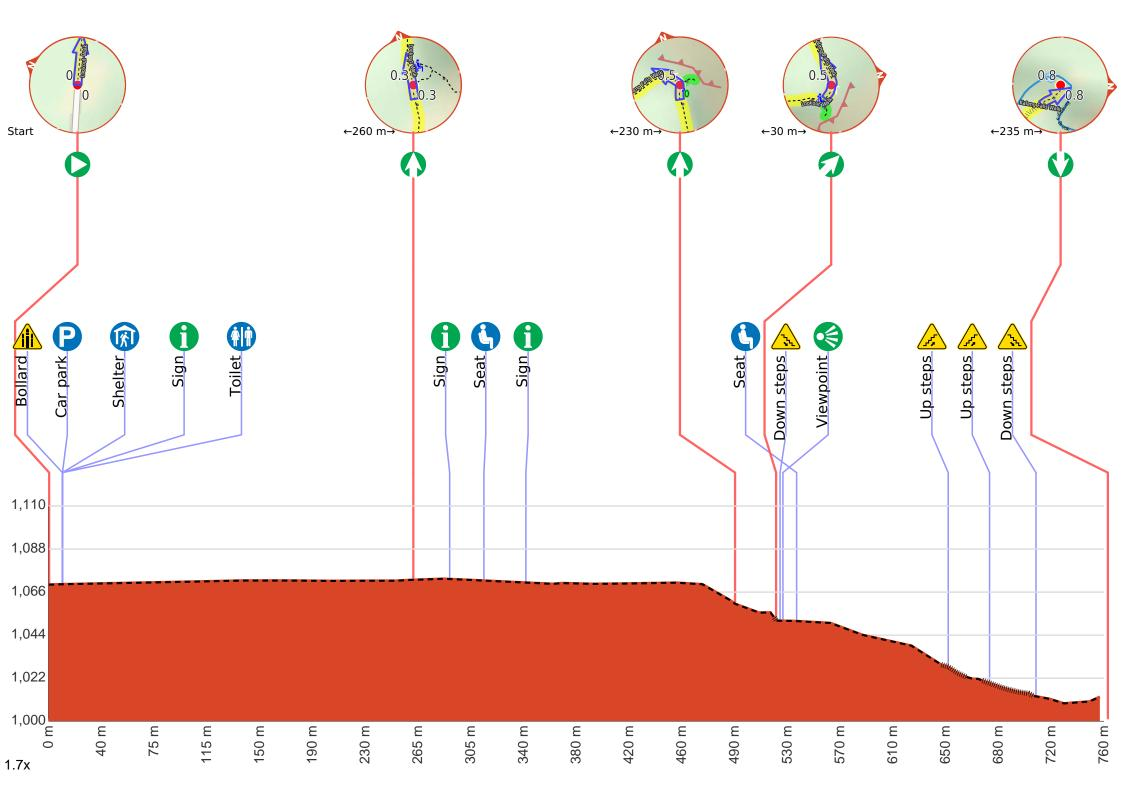
Before you start any journey ensure you;

- Tell someone you trust where you are going and what to do if you are late returning
- $\bullet \ \ \text{Have adequate equipment, supplies, skills \& knowledge to undertake this journey safely}\\$
- Consider weather forecasts, park/track closures & fire dangers
- Can respond to emergencies & call for help at any point
- Are healthy and fit enough for this journey

If not, change plans and stay safe. It is okay to delay and ask people for help.









Find the bollard at the start.



Find the car park at the start.



Find the shelter at the start.



Find the sign at the start.

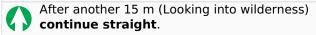


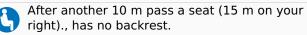
Find the toilet at the start.



After another 250 m (Plateau Walk) continue straight.







After another 30 m pass the "Looking into wilderness".

Start of an optional side trip: Side trip to Kanangra Walls lookout with views over the area.

To start this optional side trip veer right here. **Start**.

Find the seat at the start. , has no backrest.



Continue another 15 m to find Kanangra Walls Lookout at the end.



"Kanangra Walls Lookout".



Turn around and retrace your steps back the 25 m to the main route.



Back at the main route turn right and follow on from the 490 m waypoint.



After another 150 m continue straight.



After another 45 m pass a seat (on your left)., has no backrest.



Veer right.



Then head down the stone steps



Then come to the viewpoint (on your left).



After another 120 m head up the steps (about 20 m long)



After another 10 m head up the steps (about 35 m long)



Then head down the surface|wood steps (about 4 m long)



Continue another 45 m to find the end. Then turn around here and retrace the main route for 760 m to get back to the start.



A viewpoint.



About 35 m past the end is "Kalang Falls".