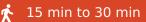



## Rocky-high Circuit Walk (Awabakal Country)











This short circuit walk offers elevated views over Lake Macquarie from Rocky-high Viewpoint. This walk offers pleasant walking beside Lake Macquarie, as well as on a guiet track inland through eucalyptus forest. If possible, complete this walk close to sunset to take advantage of the views across the lake. This local walk is recommended, with the highlight being the views from Rocky-high viewpoint. Let us begin by acknowledging the Awabakal people, Traditional Custodians of the land on which we travel today, and pay our respects to their Elders past and present.





Class 3 of 6 Formed track, with some branches and other obstacles	
Quality of track	Formed track, with some branches and other obstacles (3/6)
Gradient	Short steep hills (3/6)
Signage	Directional signs along the way (3/6)
Infrastructure	Limited facilities, not all cliffs are fenced (3/6)
Experience Required	No experience required (1/6)
Weather	Weather generally has little impact on safety (1/6)



- Turn on to Macquarie Street, B89 then drive for 770 m
- Turn slight left onto Ross Street, B89 and drive for another 3.4 km
- Turn left onto Tallawalla Road and drive for another 155 m
- Turn right onto Dilkera Avenue and drive for another 1.7 km

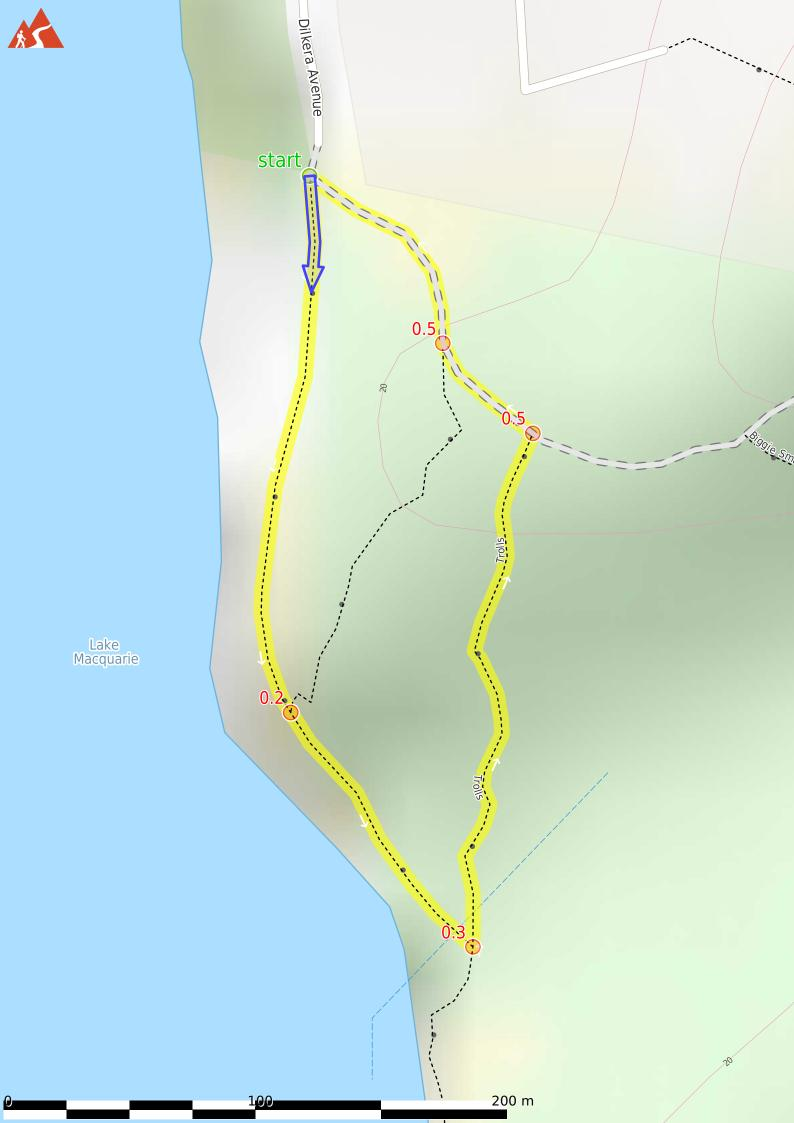


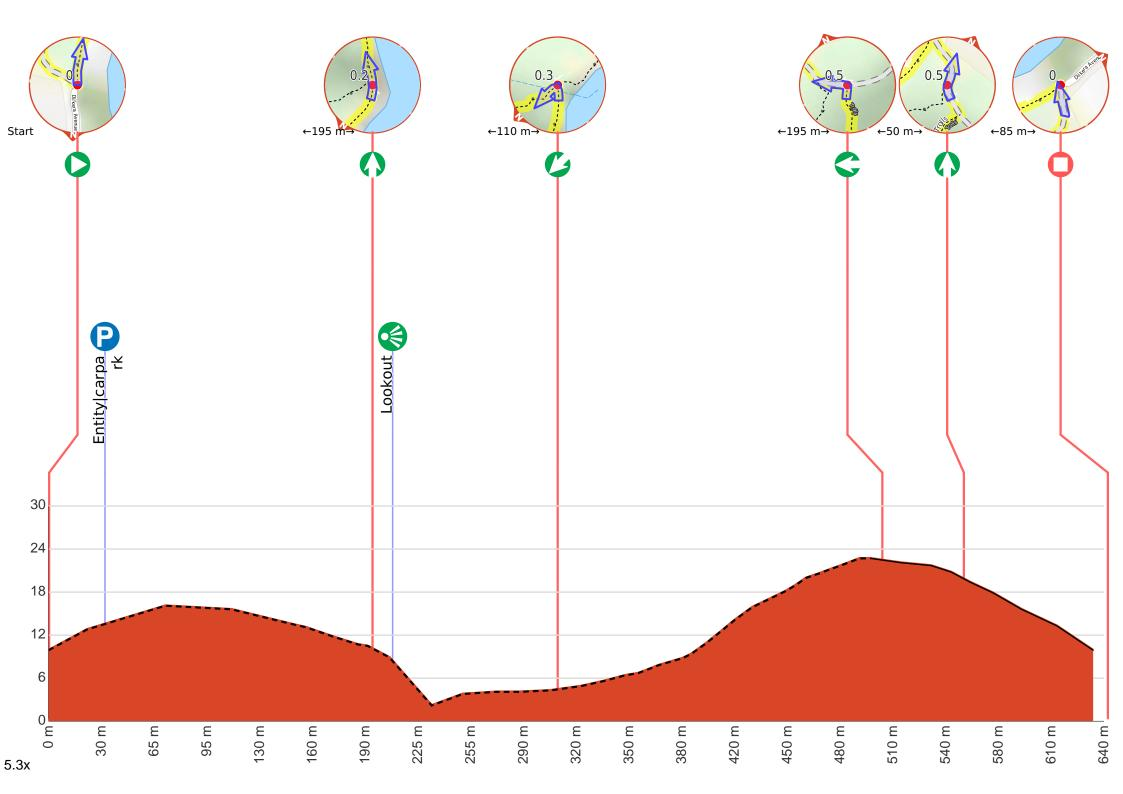
## Before you start any journey ensure you;

- Tell someone you trust where you are going and what to do if you are late returning
- · Have adequate equipment, supplies, skills & knowledge to undertake this journey safely
- Consider weather forecasts, park/track closures & fire dangers
- Can respond to emergencies & call for help at any point
- · Are healthy and fit enough for this journey

If not, change plans and stay safe. It is okay to delay and ask people for help.







Getting started: From the intersection, this walk follows the track, while initially keeping the 'Welcome to Green Point Fore Shore Reserve' sign on your left. This walk continues, passing a 'Mangrove Seed Symbol' timber signed post (on the left) after about 5m. Then this walk continues through forest for about 190m, undulating gently to climb moderately steeply up timber steps (beside a metal ring fence) to find Rockyhigh Viewpoint, with a bench seat (on the left) and views over the lake (on the right).



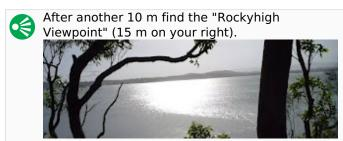
Start.

After 35 m find the "Green Point Reserve Entrance (Dilkera Avenue, Valentine)" (8 m on your right).



The Dilkera Avenue entrance (in Valentine) to Green Point Foreshore Reserve offers access to both walking and bicycling paths. There is car parking and a large grassed park overlooking Lake Macquarie, a great spot to sit or have a picnic. A short walk away in the Green Point Reserve is Rockyhigh Viewpoint over Lake Macquarie, which is fabulous at sunset.





The Rockyhigh Viewpoint (near Dilkera Avenue, Valentine) has elevated views across Lake Macquarie. There is a bench seat perfectly located to enjoy the views. This viewpoint is magnificent at sunset; a local secret.



After another 100 m turn sharp left, to head along Trolls.



After another 195 m turn left.





After another 85 m come to the end.