

## Couranga (Dharawal Country)

3 h 45 min to 4 h 30 min



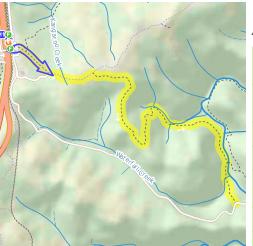






This is a pleasant walk, taking you through some of Royal National Parks more diverse ecosystems. From Waterfall Station, the walk heads through the bush and heath, before descending to the rain forest and palms on the banks of the upper Hacking River. A great walk to explore Royal National Park's floral diversity. Let us begin by acknowledging the Dharawal people, Traditional Custodians of the land on which we travel today, and pay our respects to their Elders past and present.





Class 4 of 6 Rough track, where fallen trees and other obstacles are likely	
Quality of track	Rough track, where fallen trees and other obstacles are likely (4/6)
Gradient	Very steep (4/6)
Signage	Minimal directional signs (4/6)
Infrastructure	Limited facilities (such as cliffs not fenced, significant creeks not bridged) (4/6)
Experience Required	No experience required (1/6)
Weather	Weather generally has little impact on safety (1/6)



Getting to the start: From Princes Highway, A1

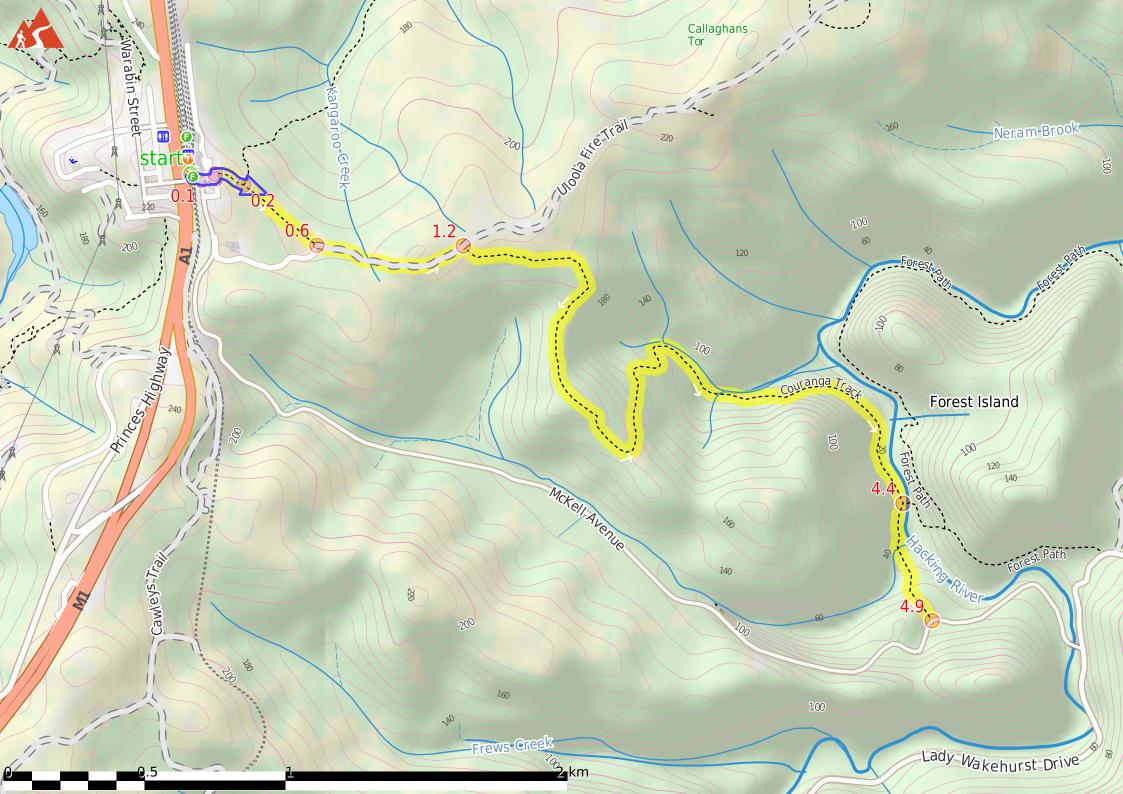
• Turn on to then drive for 175 m

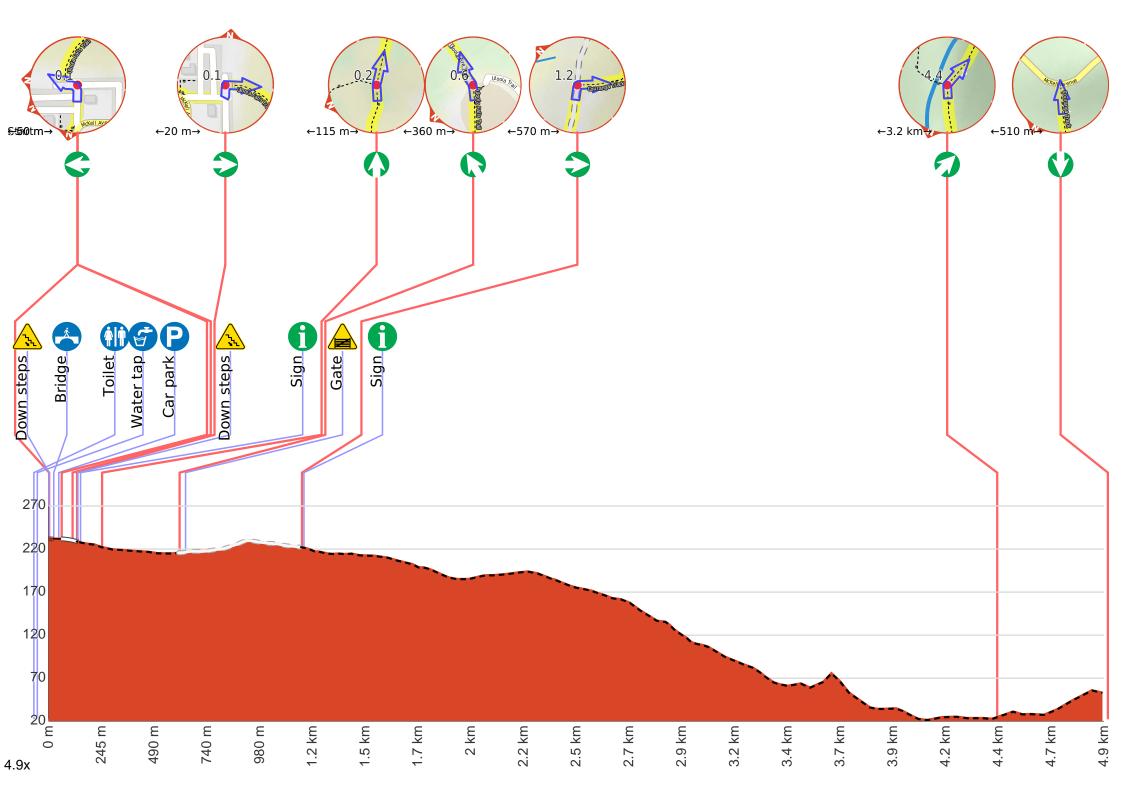
## Before you start any journey ensure you;

- Tell someone you trust where you are going and what to do if you are late returning
- Have adequate equipment, supplies, skills & knowledge to undertake this journey safely
- Consider weather forecasts, park/track closures & fire dangers
- Can respond to emergencies & call for help at any point
- Are healthy and fit enough for this journey

If not, change plans and stay safe. It is okay to delay and ask people for help.







**Getting started:** From the top of the ramp, this walk crosses the road bridge towards the station car park. The walk passes through the gap in the fence behind the car park, then follows the 'Uloola Falls' sign along the track through the dense scrub. After some time, the walk opens out at the cricket oval and follows the left-hand edge around to the signposted intersection of the 'Uloola Track'.



## Start.

Then head down the steps (about 20 m long)



Then cross the bridge (about 15 m long)



There is a toilet (about 90 m back from the start).



There is water tap (about 75 m back from the start).



After 100 m to find the "Waterfall Commuter Carpark".



After another 15 m continue straight.



After another 15 m continue straight.



After another 20 m continue straight.



After another 15 m turn left.



After another 20 m turn right.



After another 4 m continue straight.



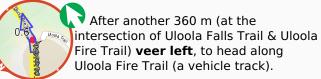
Then head down the steps (about 10 m long)



Then pass the sign (on your right).

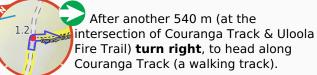


After another 100 m (at the intersection of Uloola Falls Trail & Kangaroo Creek Track) continue straight, to head along Uloola Falls Trail.





After another 30 m head through/around the gate.





After another 9 m pass the sign.



After another 3.2 km **veer right**, to head along Couranga Track.



Continue another 510 m to find the end. Then turn around here and retrace the main route for 4.9 km to get back to the start.