

## Karri Lake Trail

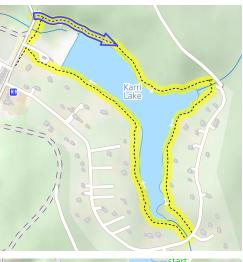








Starting from the gravel car park on Wheatley Coast Road, Quinninup, this walk takes you on a circuit around Karri Lake. The trail is pretty serene and idyllic, which makes it suitable for a refreshing experience through the old karri trees and diverse vegetation. Isolate yourself and enjoy the pristine views through the trail. There are also fallen logs along; make sure to have a look at them as you can find fungi and different types of moss growing on them. Additionally, it is possible to encounter wildlife such as local kangaroos. Let us begin by acknowledging the Traditional Custodians of the land on which we travel today, and pay our respects to their Elders past and present.







Clear and well formed track or trail	
Quality of track	Clear and well formed track or trail (2/6)
Gradient	Gentle hills with occasional steps (2/6)
Signage	Clearly signposted (2/6)
Infrastructure	Generally useful facilities (such as fenced cliffs and seats) (2/6)
Experience Required	No experience required (2/6)
Weather	Weather generally has little impact on safety (2/6)
Catting to the start. From Cauth Wastern Highway 1 Ovinning	

Getting to the start: From South Western Highway, 1, Quinninup.

• Turn on to Wheatley Coast Road then drive for 2.8 km

## Before you start any journey ensure you;

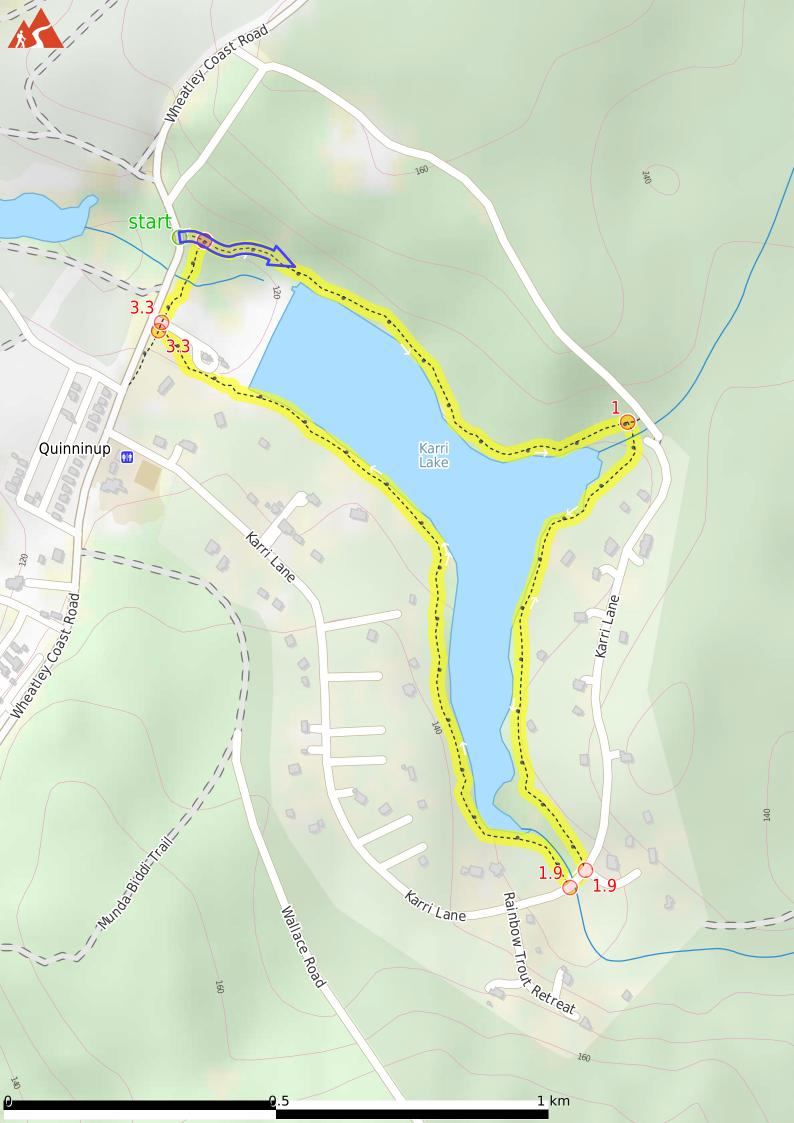
- Tell someone you trust where you are going and what to do if you are late returning
- Have adequate equipment, supplies, skills & knowledge to undertake this journey safely

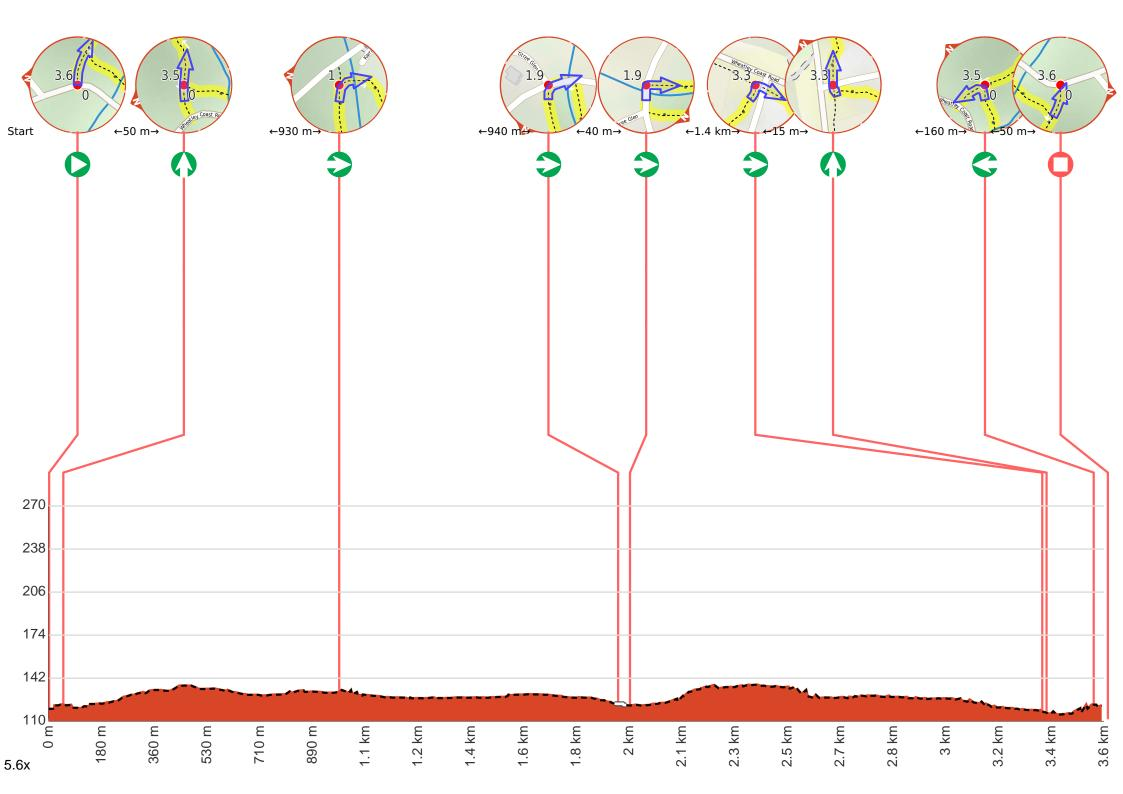
238

- Consider weather forecasts, park/track closures & fire dangers
- · Can respond to emergencies & call for help at any point
- · Are healthy and fit enough for this journey

If not, change plans and stay safe. It is okay to delay and ask people for help.







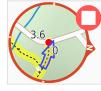




After another 160 m turn left.



After another 50 m continue straight.



After another 50 m come to the end.



After another 930 m turn right.



After another 940 m (at the intersection of Karri Lane & Titree Glen) turn right, to head along Karri Lane (a residential road).



After another 40 m turn right.



After another 1.4 km turn right.



After another 15 m continue straight