

Black Mountain Forest Track Circuit

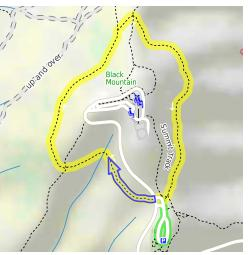








Black Mountain Forest Track Circuit, Black Mt. Nature Reserve starts near Black Mountain Drive, Acton leading via the scenic Forest Track around the summit of Black Mt. and back. As you pivot around the mountain, expect to see panoramic views of Canberra in every part of the journey. Also look out for parrots whilst walking through the eucalyptus-dominated woodland, and see if you can get them to say hi. Drive up to the summit and squeeze out all the views you can get since you're so close to the top. Keep in mind that you need to take all your rubbish with you, so pack accordingly. Let us begin by acknowledging the Traditional Custodians of the land on which we travel today, and pay our respects to their Elders past and present.







Class 3 of 6 Formed track, with some branches and other obstacles	
Quality of track	Formed track, with some branches and other obstacles (3/6)
Gradient	Short steep hills (3/6)
Signage	Clearly signposted (1/6)
Infrastructure	Generally useful facilities (such as fenced cliffs and seats) (2/6)
Experience Required	No experience required (2/6)
Weather	Weather generally has little impact on safety (2/6)

Getting to the start: From Parkes Way

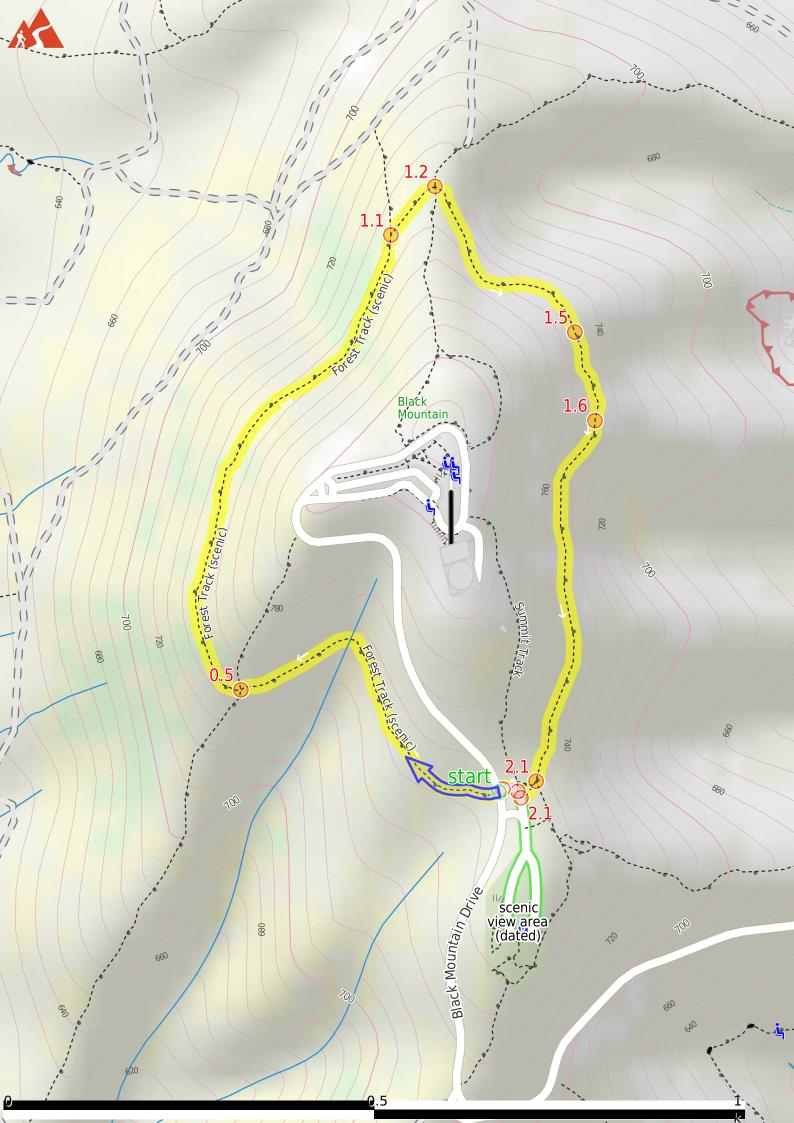
- Turn on to Clunies Ross Street Offramp then drive for 260 m
- Turn slight right onto Clunies Ross Street Offramp and drive for another 10 m
- Turn right onto Clunies Ross Street and drive for another 410 m
- Keep left and drive for another 2 km

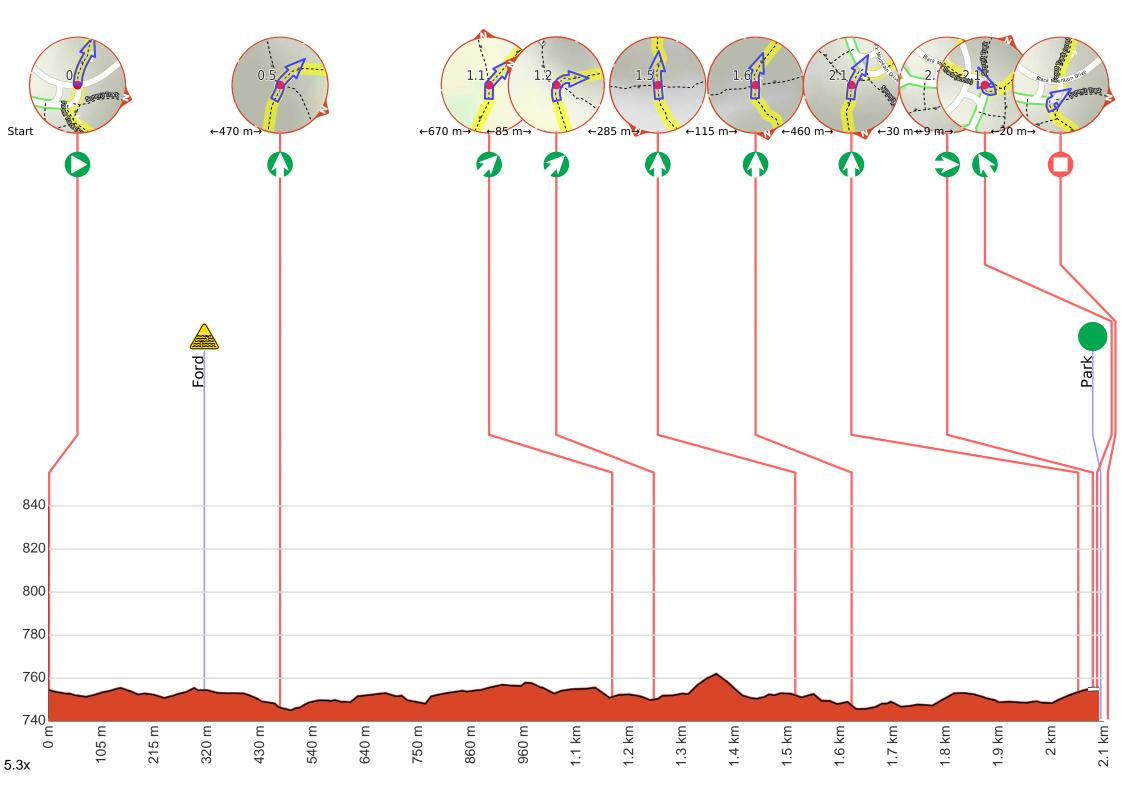
Before you start any journey ensure you;

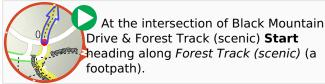
- Tell someone you trust where you are going and what to do if you are late returning
- Have adequate equipment, supplies, skills & knowledge to undertake this journey safely
- Consider weather forecasts, park/track closures & fire dangers
- · Can respond to emergencies & call for help at any point
- · Are healthy and fit enough for this journey

If not, change plans and stay safe. It is okay to delay and ask people for help.



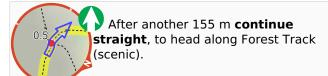


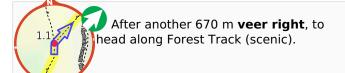






After 315 m cross the ford.





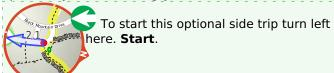


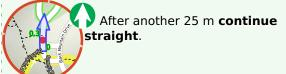
After another 285 m **continue straight**, to head along Forest Track (scenic).

After another 115 m continue straight, to head along Forest Track (scenic).



Start of an optional side trip: An optional side trip taking you to a scenic area with multiple lookout points if you're still hungry for views.

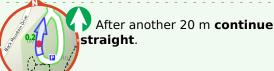




- After another 90 m head into the "scenic view area (dated)".
- After another 70 m come to the viewpoint (25 m on your left).



After another 25 m come to the viewpoint (35 m on your left).

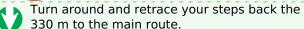


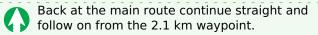
After another 25 m come to the viewpoint (30 m on your left).

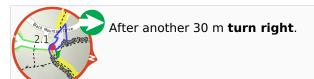
After another 70 m continue straight.



After another 9 m come to the end.







After another 15 m pass the "scenic view area (dated)" (75 m on your left).



